

#### India Meteorological Department (Ministry of Earth Sciences)

#### **SPECIAL BULLETIN NO. 2**

TIME OF ISSUE:1300 HOURS IST DATED: 06.12.2022 FROM: INDIA METEOROLOGICAL DEPARTMENT (FAX NO. 24643965/24699216/24623220) TO: CONTROL ROOM, NDM, MINISTRY OF HOME AFFAIRS (FAX.NO. 23093750) CONTROL ROOM NDMA (FAX.NO. 26701729) CABINET SECRETARIAT (FAX.NO.23012284, 23018638) PS TO HON'BLE MINISTER FOR S & T AND EARTH SCIENCES (FAX NO.23316745) SECRETARY, MOES (FAX NO. 24629777) H.Q. (INTEGRATED DEFENCE STAFF AND CDS) (FAX NO. 23005137/23005147) DIRECTOR GENERAL, DOORDARSHAN (23385843) DIRECTOR GENERAL, AIR (23421105, 23421219) PIB MOES (FAX NO. 23389042) UNI (FAX NO. 23355841) D.G. NATIONAL DISASTER RESPONSE FORCE (NDRF) (FAX NO. 26105912, 2436 3260) DIRECTOR, PUNCTUALITY, INDIAN RAILWAYS (FAX NO. 23388503) CHIEF SECRETARY, ANDAMAN & NICOBAR ISLANDS (FAX NO. 03192-232656) CHIEF SECRETARY, GOVT. WEST BENGAL (FAX NO. 033-22144328) CHIEF SECRETARY, GOVT. OF ODISHA (FAX NO. 0674 -2536660) CHIEF SECRETARY, GOVT. OF ANDHRA PRADESH (FAX NO. 0863-2441029, 08645-246600) CHIEF SECRETARY, GOVT, OF TAMIL NADU (FAX NO, 044-25672304) CHIEF SECRETARY, GOVT. OF PUDUCHERRY (FAX NO. 0413-2337575, 2334145)

### Sub: Well marked low pressure area Southeast Bay of Bengal

A Well marked low pressure area lies over Southeast Bay of Bengal at 0830 hours IST of 06<sup>th</sup> December 2022. It is likely to move west-northwestwards and concentrate into a Depression over Southeast Bay of Bengal by today evening. Thereafter, it is likely to continue to move west-northwestwards, intensify further gradually into a Cyclonic Storm around 7<sup>th</sup> December evening and reach Southwest Bay of Bengal off north Tamil Nadu-Puducherry & adjoining south Andhra Pradesh coasts by 08th December morning. It will continue to move west-northwestwards towards north Tamil Nadu-Puducherry & adjoining south Andhra Pradesh coasts during subsequent 48 hours.

Date/Time(IST)	Position (Lat. <sup>⁰</sup> N/ long. <sup>⁰</sup> E)	Maximum sustained surface wind speed (Kmph)	Category of cyclonic disturbance
06.12.22/0830	8.0/89.8	25-35 gusting to 45	Well marked Low Pressure Area
06.12.22/1730	8.5/88.3	40-50 gusting to 60	Depression
07.12.22/0530	8.9/86.5	50-60 gusting to 70	Deep Depression
07.12.22/1730	9.4/85.2	60-70 gusting to 80	Cyclonic Storm
08.12.22/0530	10.1/84.0	70-80 gusting to 90	Cyclonic Storm
08.12.22/1730	10.8/82.8	80-90 gusting to 100	Cyclonic Storm
09.12.22/0530	11.5/81.6	80-90 gusting to 100	Cyclonic Storm
09.12.22/1730	12.3/80.5	70-80 gusting to 90	Cyclonic Storm
10.12.22/0530	13.0/79.8	65-75 gusting to 85	Cyclonic Storm

### Forecast track and intensity are given below:

## Warnings:

## (i) Rainfall (warning graphics enclosed)

- Light/moderate rainfall at most places with isolated heavy falls very likely over Andaman & Nicobar Islands on 06th December, 2022.
- Light to moderate rainfall at most places with heavy to very heavy falls at isolated places very likely over coastal Tamilnadu, Puducherry & Karaikal and adjoining areas off south coastal Andhra Pradesh on 8<sup>th</sup> December.
- Light to moderate rainfall at most places with heavy to very heavy rainfall at a few places and extremely heavy rainfall at isolated places very likely over north coastal Tamilnadu, Puducherry and adjoining south Coastal Andhra Pradesh and isolated heavy to very heavy rainfall likely over north interior Tamilnadu and adjoining Rayalaseema on 9<sup>th</sup> December.
- It is likely to reduce with rainfall at many places with heavy to very heavy rainfall at isolated places likely over north Tamilnadu and Rayalaseema and south Andhra Pradesh on 10th December.

## (ii) Wind warning:

- Squally weather with wind speed reaching 40-45 kmph gusting to 55 kmph very likely over Andaman & Nicobar Islands and Andaman Sea on 06<sup>th</sup> December.
- Squally wind speed reaching 45-55 kmph gusting to 65 kmph likely over Southeast Bay of Bengal on 06<sup>th</sup> and it would increase gradually becoming 50-60 kmph gusting to 70 kmph on 7<sup>th</sup> December and then reduce to 40-45 kmph gusting to 55 kmph on 8<sup>th</sup> Dec.
- Squally wind speed reaching 40-50 kmph gusting to 60 kmph likely to prevail over Southwest Bay of Bengal on 6<sup>th</sup>. It would increase gradually becoming 50-60 kmph gusting to 70 kmph from 7<sup>th</sup> morning and Gale wind speed reaching 70-80 kmph gusting to 90 kmph likely over the same region on 08<sup>th</sup> and 9<sup>th</sup>. It would decrease thereafter gradually.
- Squally wind speed reaching 40-50 kmph gusting to 60 kmph likely to commence along & off Tamilnadu, Puducherry, south Andhra Pradesh and north Sri Lanka coasts coast from 08th December morning becoming 50-60 kmph gusting to 70 kmph from 08th December evening, 70-80 kmph gusting to 90 kmph from 09th December evening to 10<sup>th</sup> December morning. It is likely to reduce gradually to 50-60 kmph gusting to 70 kmph by afternoon of 10th December evening and then to 40-50 kmph gusting to 60 kmph by 10th December night.
- Squally wind speed reaching 40-50 kmph gusting to 60 kmph likely over Gulf of Mannar from 08th December evening becoming 50-60 kmph gusting to 70 kmph from 09th December evening to 10<sup>th</sup> December morning. It is likely to reduce gradually thereafter.

## (iii) Sea condition

- Sea condition likely to be rough to very rough over Andaman Sea on 6th.
- Sea condition likely to be rough to very rough over Southeast Bay of Bengal during 6<sup>th</sup> & 7<sup>th</sup>.
- Sea condition likely to be rough to very rough over Southwest and adjoining areas of Westcentral Bay of Bengal till 7<sup>th</sup> evening and very rough to high thereafter till 10<sup>th</sup> evening and improve gradually thereafter.

Sea condition likely to be rough to very rough along & off South Andhra Pradesh, Tamil Nadu, Puducherry and Sri Lanka coasts on 7<sup>th</sup>, 8th and 10<sup>th</sup> and high on 9<sup>th</sup> December.

## (iv) Fishermen Warning (warning graphics enclosed)

Fishermen are advised not to venture into:

- Andaman Sea on 6 December.
- Southeast Bay of Bengal from 06th-07th December.
- Southwest Bay of Bengal from 06th-10th December
- Along & off Sri Lanka coast from 07th-09th December.
- Along & off Tamilnadu, Puducherry and South Andhra Pradesh coast and Gulf of Mannar from 07th-10th December

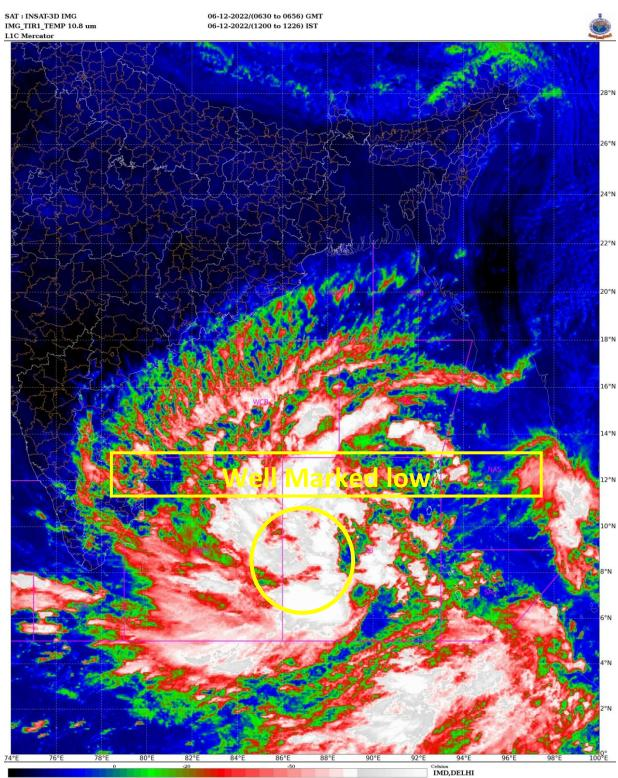
### (v) Adverse Weather Warning for onshore and off-shore operations

Regulate onshore and offshore operations over Southeast Bay of Bengal on 6<sup>th</sup> & 7<sup>th</sup> and over Southwest Bay of Bengal, along and off Tamilnadu, Puducherry and South Andhra Pradesh coast and Gulf of Mannar during 8<sup>th</sup>-10<sup>th</sup> December.

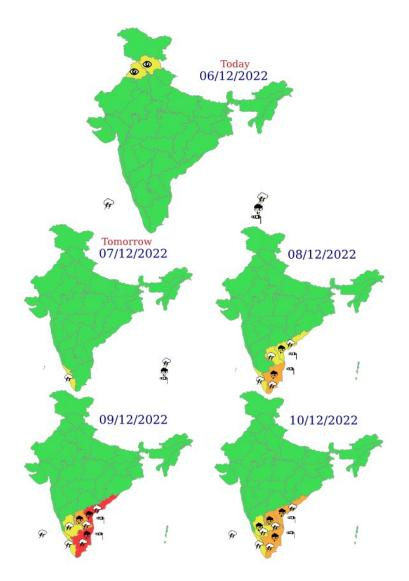
The system is under continuous surveillance and the next message will be issued at 1130 hours IST of tomorrow, the 7<sup>th</sup> Dec, 2022.

## (DR RK JENAMANI) Scientist F, Cyclone Warning, New Delhi

Copy to: ACWC Kolkata/ ACWC Chennai/ CWC Bhubaneswar/CWCVisakhapatnam/MO Port Blair



# Multi hazard Warning Graphics

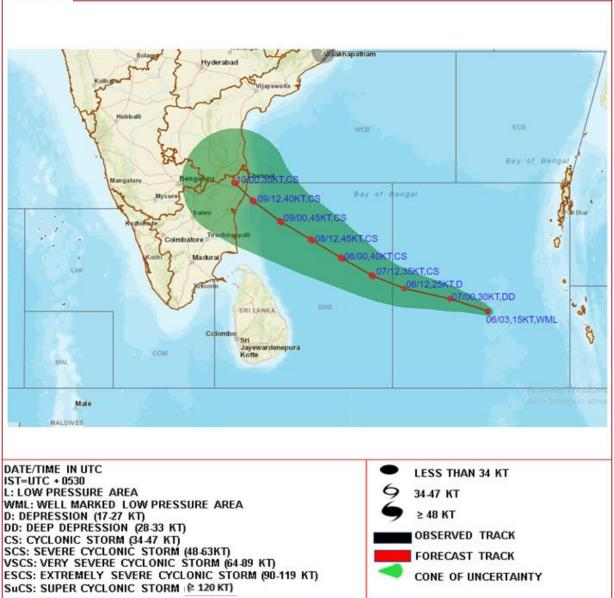


*LEGEND*: Heavy Rainfall: 64.5 to 115.5mm, Very Heavy Rainfall: 115.6 to 204.4mm Most Places: more than 76% of total stations, Isolated Places: Less than 25% of total



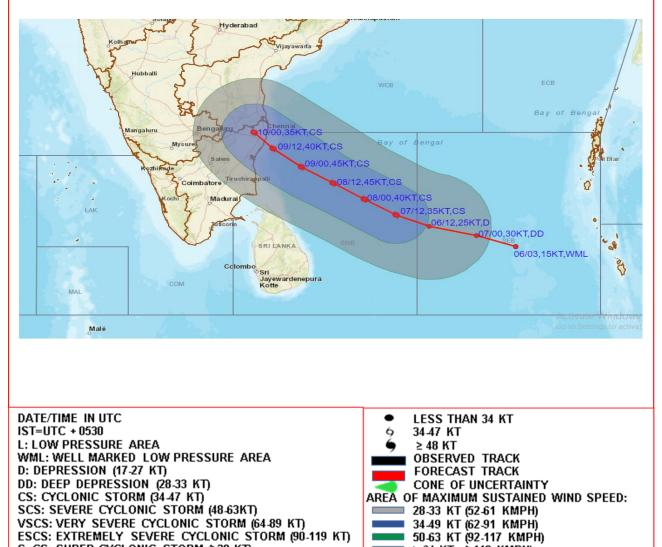


# OBSERVED AND FORECAST TRACK OF WELL MARKED LOW PRESSURE AREA OVER SOUTHEAST BAY OF BENGAL BASED ON 0300 UTC OF 06<sup>th</sup> DECEMBER, 2022.





OBSERVED AND FORECAST TRACK ALONGWITH QUADRANT WIND DISTRIBUTION OF WELL MARKED LOW PRESSURE AREA OVER SOUTHEAST BAY OF BENGAL BASED ON 0300 UTC OF 06<sup>th</sup> DECEMBER, 2022.



SUCS: SUPER CYCLON	IC STORM (≥20 KT)	≥ 64 KT (≥118 KMPH)		
IMPACT OVER THE SEA				
MSW (knot/kmph)	Impact	Action		
28-33 (52-61)	Very rough seas	Total suspension of fishing operations		
34-49 (62-91)	High to very high seas	Total suspension of fishing operations		
50-63 (92-117)	Very high seas	Total suspension of fishing operations		
≥ 64 (≥118)	Phenomenal	Total suspension of fishing operations		

